3-4 October 2021 Vigo, Spain



SIM $\mathbb{E}RP \bigcirc$ Spatio-temporal variability of mid-size pelagic fishes in the Gulf of Cadiz shelf waters in relation to climatic and environmental drivers



José Antonio Canseco¹, María Ángeles Torres², Edwin Niklitschek¹, Fernando Ramos²

Introduction

Modeling spatio-temporal patterns of mid-size pelagic fish species (MSPFS) distribution and density is of great interest from the standpoint of both their management and conservation. Herein, temporal changes in the spatial patterns of five MSPFS off the Gulf of Cadiz are analyzed from acoustic surveys data (2007-2017).

In particular, we evaluated intra-specific variability over time and space and relate such fluctuations to environmental and climatic drivers aimed to provide support to the implementation of a future ecosystem approach to fisheries management in this region.

Material and methods

Study area:

Gulf of Cadiz ICES 9a South (Fig. 1)

Datasets:

- ECOCADIZ acoustic surveys (2007-2017), summer season and continental shelf (20-200 m)
- Spatial indicators: center of gravity, inertia and isotropy (Bez, 1997)
- *Environmental drivers*: sea surface temperature, sea surface chlorophyll (Rodell et al. 2007) and salinity.
- Climatic drivers: North Atlantic Oscillation and Atlantic Multidecadal Oscillation.

Statistical analyses:

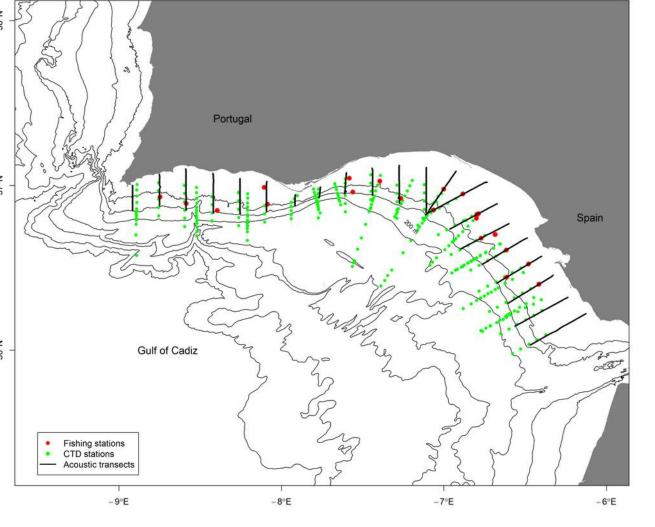


Fig. 1. Study area showing the acoustic transects, fishing and CTD stations conducted during a standard ECOCADIZ survey

GAMM modeling, Correlation tests. All statistical analyses and mapping were conducted and coded in R.

•<u>Geostatistical modeling</u>: probability of presence, conditional density and relative abundance index (RAI) through INLA

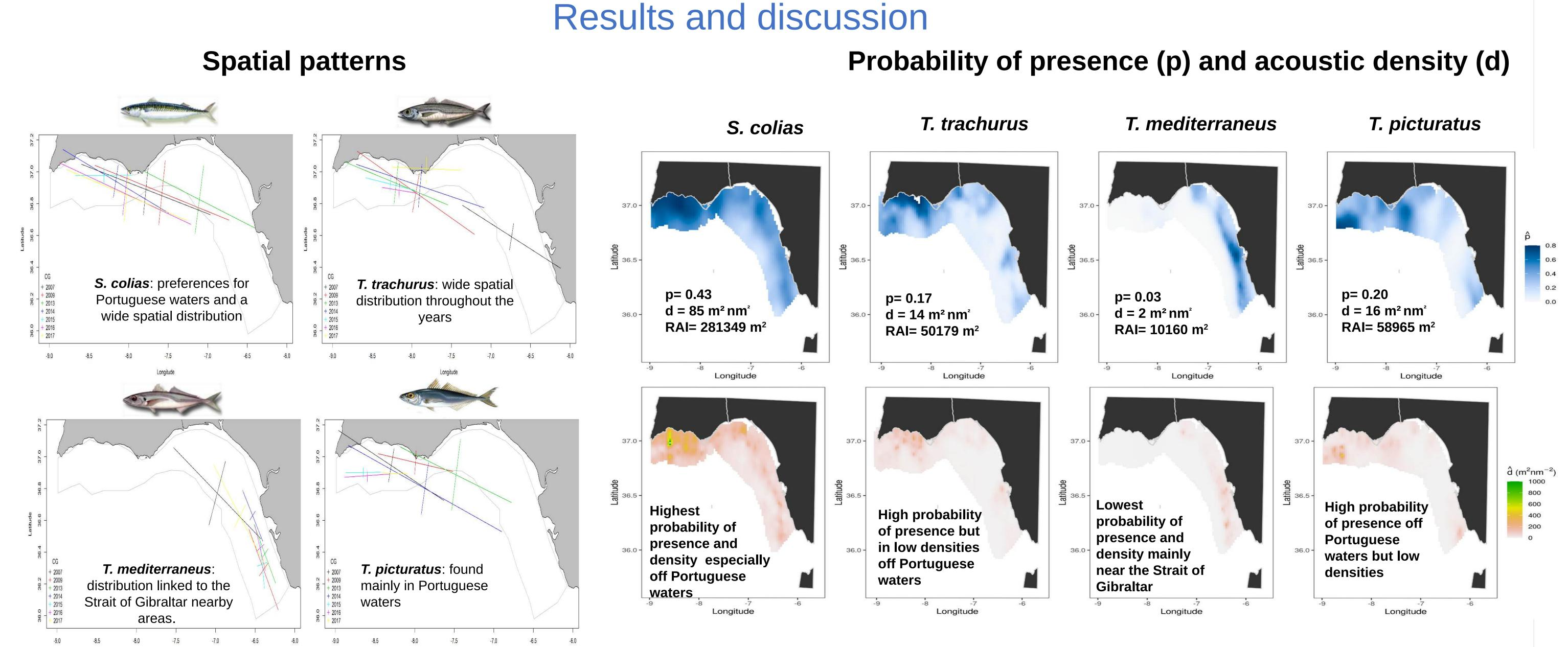
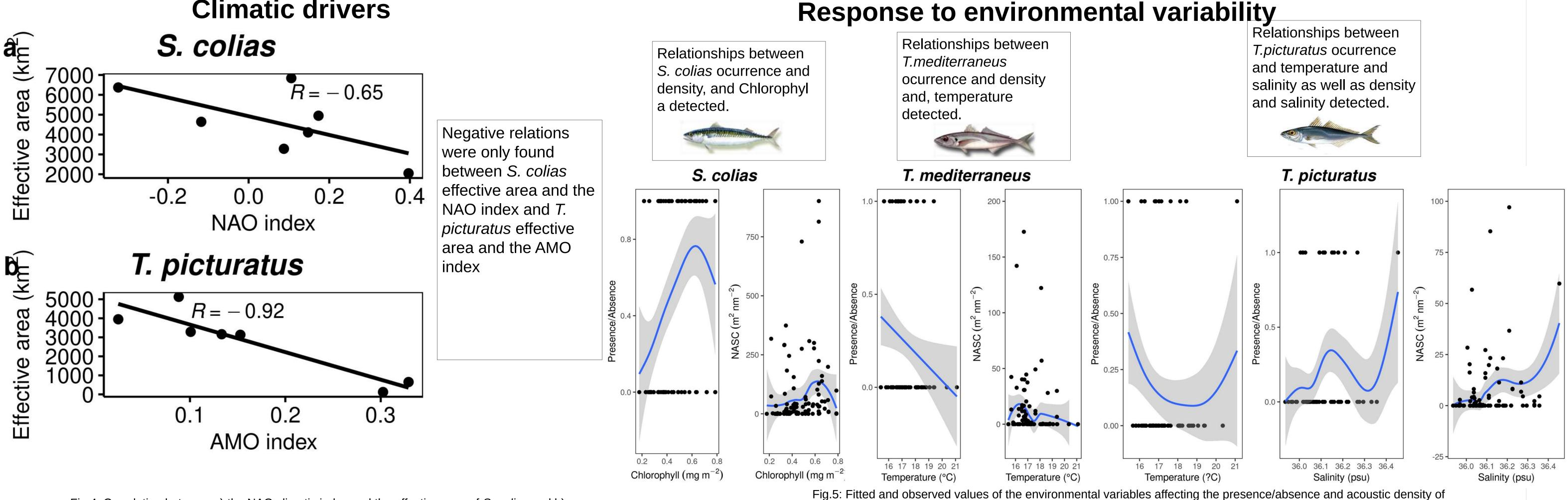


Fig.2: Center of gravity and inertia for the MSPFS inhabiting the GoC for the period 2007-2017. All years are grouped in each map with different colors identifying each one of them



Fig.3: Predicted overall distribution (p) and density (d) of the MSPFS S. colias, T. trachurus, T. mediterraneus and T. picturatus estimated by fitting a spatio-temporal model for the period 2007-2017.





പ

area

Effectiv

Fig.4: Correlation between a) the NAO climatic index and the effective area of *S. colias* and b) the AMO index and the effective area of *T. picturatus*.

Conclusions and future directions

The main findings of the present work will serve as increased knowledge about the studied species and as management tools for the implementation of an ecosystem based approach to fisheries management. Some species such as S.colias and T. picturatus use the GoC as recruitment areas while most of them (except T. *mediterraneus*) use the upwelling system south of Portugal as a feeding area. Future research is already being performed to estimate and map habitat suitability for each MSPFS populations considering more environmental variables aimed to establish essential fish habitats.

Acknowledgments

the MSPFS S.colias, T. mediterraneus and T. picturatus. No relationships were observed for T. trachurus

Thanks to the Instituto Español de Oceanografia, the scientific team from the acoustic surveys and Marina Delgado, Luis Silva, Jorge Tornero and Gustavo Freire.

References

-Bez, N., 1997. Statistiques individuelles et géostatistique transitive en écologie halieutique. Thèse Dr. En géostatistique. ENSMP, France, 276p. -Lindgren F, Rue H, Lindström J (2011) An explicit link between Gaussian fields and Gaussian Markov random fields: the stochastic partial differential equation approach. J R Stat Soc Ser B Stat Methodol 73:423–498. -Rodell M & Kato H. Beaudoing, NASA/GSFC/HSL (08.16.2007), GLDAS CLM Land Surface Model L4 3 Hourly 1.0 x 1.0 degree Subsetted, version 001, Greenbelt, Maryland, USA:Goddard Earth Sciences Data and Information Services Center (GES DISC), Accessed Enter User Data Access Date at doi:10.5067/83NO2QDLG6M0

¹Centro i~mar, Universidad de Los Lagos, Chile, ² Instituto Español de Oceanográfico de Cádiz. Puerto pesquero, muelle de levante s/n, 11006, Cádiz, Spain. Email: joseantonio.canseco@alumnos.ulagos.cl.cl